

#### COMPLETE STREETS AND MOBILE MAPPING

A CASE STUDY FOR WHAT'S COMING DOWN THE ROAD

- Real-time 360° capture of 3D graphical data
- Precision instrument for creating a "cloud" of computer-generated data points with intricate details and true coordinate positioning of every point
- 3D High definition photography with cloud data points attached
- Software tools for converting images into computer-generated 3D models and conventional CAD drawings
- Data can be used in a virtual reality setting to aid in crime investigations as well as courtroom presentations
- High definition presentations as well as video fly-thru's can be created from collected data





#### **Laser Scanning Capabilities:**

- Infrastructure
  - ✓ Safe, cost-effective roadway surveys
- Sites
  - ✓ Capable of capturing small to very large sites up to hundreds.
  - ✓ Crime scene data collection without tampering site evidence
- Buildings
  - ✓ Small buildings and tall buildings can be surveyed, both inside and out. Digital photos can be overlaid for added realism
  - ✓ Individual rooms can be scanned for evidence and use in the crime investigation
  - Such items as bullet trajectory can be mapped in 3D and analyzed





#### **Uses of Scanning:**

- Historic Preservation
- Detailed Measurements
- Surveying Hard-to-Reach Areas
- Construction Progress
- Record Exact Data
- Hazard Surveying
- Accident Reconstruction
- Crime Scene Investigations
- Law Enforcement Strategic Planning for large area venues







Time-of-flight (pulsed) measurement





Phase-based (continuous) measurement









#### **Mobile Laser Scanners:**

 Variety of manufactures. (Riegel, Topcon, Leica, MDL, LidarUSA)



 Mobile scanners are available with both TOF and Phase based scanners

Most utilize GPS observations in combination with Inertia positioning



Results available real-time or post processed









#### **Benefits of Scanning Include:**

- Immediate real-time information
- Measurement in inaccessible / unsafe areas
- Significant overall time-savings
- Attainment of 4-6 mm accuracy
- Elimination of traffic outages
- Development of extensive detailed database
- More "bang for the buck", capturing a large amount of data compared to conventional survey techniques





#### About HDS

#### **Software Utilized for Scanning and Processing:**

- Leica Cyclone
- Leica Cloudworx
- ClearEdge Edgewise
- Point tools
- AutoCAD
- Civil 3d

- MicroStation
- Inroads
- Pointools / Rhino
- Trimble office
- Leica Level pack
- Carlson Software





#### Scanlook

- Flexible form factor can accommodate a variety of scanner/IMU configurations
- Ability to scan at highway speeds
- Utilizes static scanners which can be used outside the mobile platform
- Flexible mounting options allow for mounting on a variety of platforms
- Maximum scan data of 1.7 million points a second
- Platform agnostic, land sea or aerial vehicle mounting





#### **Variety of Mounting Platforms**











### Laser Scanning & Asset Inventory

#### **Benefits of Scanning for Asset Inventory**

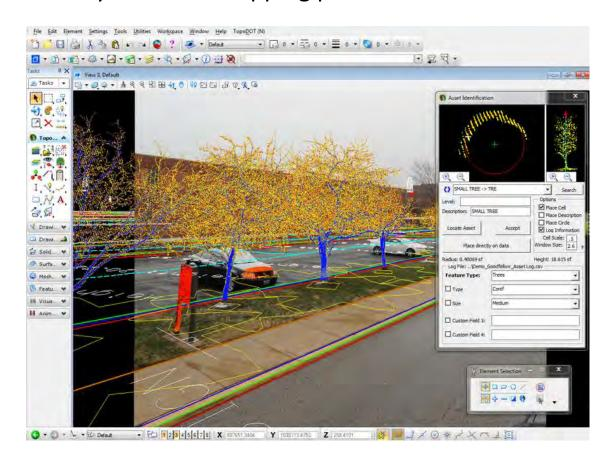
- Merging 3D data and imagery produces a visually-rich, 3D environment from which accurate measurements can be made
- Information can be extracted to produce a detailed inventory
- Exported into a user-friendly GIS system
- Data collection of detailed elements can be used in investigations






#### Laser Scanning & Asset Inventory

 Features such as vegetation, signage, small/large objects, skid marks, liquid patterns, etc. can be accurately located, analyzed and exported to any end-user mapping platform





### Project Experience




### Project Experience

City of Albany















### Project Experience USCG Facility New Haven CT








### Project Experience

Architectural Preservation Yaddo







# Project Experience Whiteface Memorial Highway



## Project Experience Whiteface Memorial Highway



## Project Experience Whiteface Memorial Highway








# Project Experience Fonda Bypass



# Project Experience Fonda Bypass



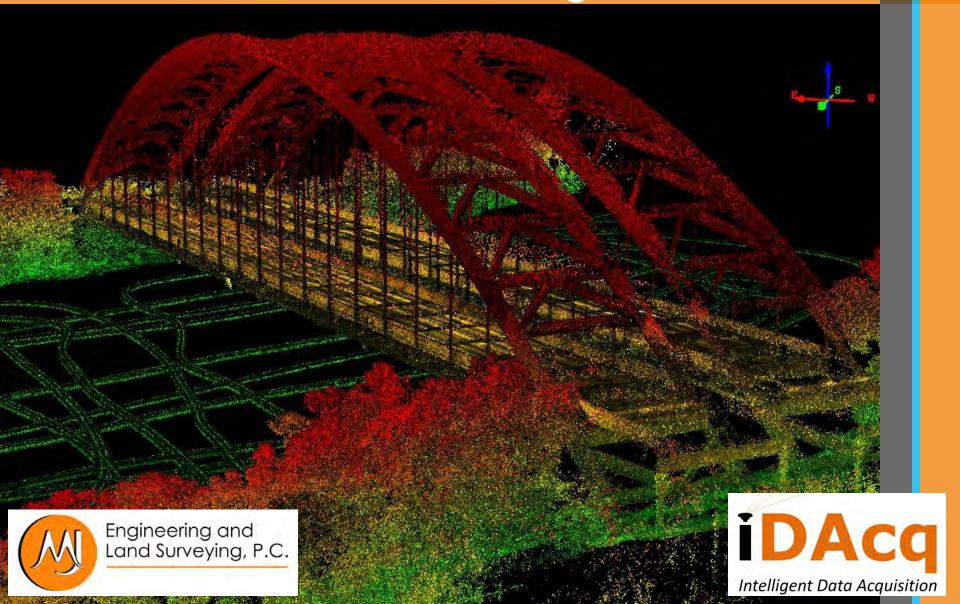
# Project Experience Fonda Bypass













# Project Experience Campus Mapping – Emma Willard





### Project Experience Rexford Bridge




Intelligent Data Acquisition















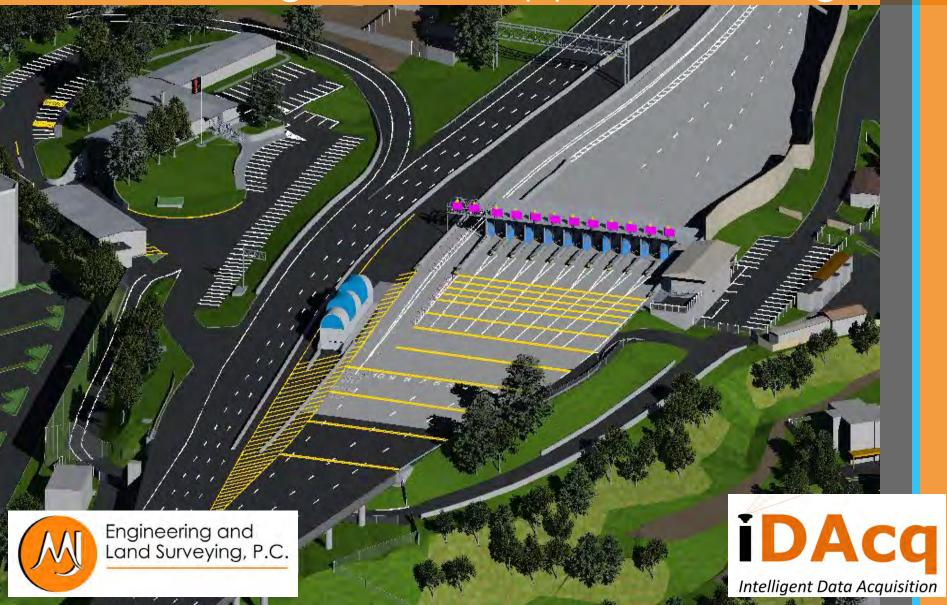
#### Project Experience Superstorm Sandy Recovery - NYCT



# Project Experience Superstorm Sandy Recovery - NYCT



# Project Experience 3D Modeling of New Tappan Zee Bridge



# Project Experience 3D Modeling for the New Tappan Zee




## GLOBALFOUNDRIES Chip Fab Plant




# GLOBALFOUNDRIES Clean Room




### Project Experience Grand Central Station



### Project Experience Destruction from Hurricane Irene



# Project Experience Destruction from Hurricane Irene




#### Project Experience



## Project Experience Denver International Airport



### Project Experience Con Ed



#### Summary of Topics

What are the primary types of scanners?

Time of flight versus phase based, mobile versus static

Some additional benefits of having 3D data available:

Visualization, coordination, simulation and optimization from 3D, 4D and BIM computer technologies

Scheduling/coordination Issues that can be addressed

Scan team is an independent element, can work on their own without need for specialized access or support

Benefit to technical teams (field/office)

Software available for the engineer to immediately utilize the data





#### Summary of Topics

Logistical concerns when using the scanner

Temperature/climate impacts on the data

Why compare data sets to design models

Quantity verifications

Why compare "Computer generated" versus as-built

conflicts can be addressed

When to deploy static or mobile scanning?

Level of accuracy and resolution required, time allotted


Cost/benefit of utilizing scanning over more traditional survey methods

Speed of data collection, obtaining a digital site record





#### Questions?





**IDACQ**Intelligent Data Acquisition